SITE @ 2 MINEVEIGH ROAD NEWMILLS DUNGANNON CO. TYRONE BT71 4EE



working harder to make your move easier

26 Church Street, Dungannon, Co. Tyrone, N. Ireland BT71 6AB

T: (028) 8772 6992 F: (028) 8772 6460 E: tom@tomhenryandco.com

PRIME ELEVATED BUILDING SITE IN A HIGHLY SOUGHT-AFTER LOCATION

THIS PRIME ELEVATED BUILDING SITE EXTENDS TO CIRCA. 0.4 ACRES AND BENEFITS FROM FULL PLANNING PERMISSION GRANTED, FOUNDATIONS IN PLACE & DETACHED GARAGE PARTIALLY CONSTRUCTED FOR A STUNNING DETACHED TWO STOREY RESIDENCE (APPROX. 2960 SQ FT – SEE ELEVATIONS & FLOORPLANS ATTACHED).

WITH VIEWS OVER BEAUTIFUL OPEN COUNTRYSIDE & ANNAGINNY FISHERY AND CONVENIENTLY LOCATED ONLY APPROX. 1 MILE FROM NEWMILLS VILLAGE AMENITIES AND APPROX. 1.8 MILES FROM THE MAIN DUNGANNON TO COOKSTOWN ROAD FOR COMMUTING TO EITHER TOWN, THIS "READY-TO-GO" SITE IS SURE TO APPEAL TO THOSE SEEKING TO SELF-BUILD THEIR "FOREVER FAMILY HOME" AND DISCERNING CONTRACTORS / BUILDERS ALIKE.

FULL PLANNING PERMISSION - FOOTINGS IN PLACE - POPULAR & CONVENIENT LOCATION - C. 0.4 ACRES



OFFERS OVER: £89,950

PLANNING LEGISLATION & MAPS FOR I.D. PURPOSES OVERLEAF...

www.tomhenryandco.com

SITE FEATURES...

- A SUPERB ELEVATED BUILDING SITE.
- VIEWS OF OPEN COUNTRYSIDE / ANNAGINNY FISHERY.
- HIGHLY SOUGHT-AFTER LOCATION POPULAR FOR BESPOKE LUXURY HOMES.
- > CONVENIENT TO LOCAL VILLAGES & TOWNS:
 - NEWMILLS VILLAGE: APPROX. 1 MILE.
 - DUNGANNON TOWN CENTRE: APPROX. 4 MILES.
 - COOKSTOWN TOWN CENTRE: APPROX. 7.5 MILES.
- SITE CIRCA. 0.4 ACRES (SEE MAP ATTACHED).
- > FULL PLANNING PERMISSION PASSED (M/2006/2162/RM).
- PLANNING FOR A STUNNING 2 STOREY DETACHED DWELLING WITH GARAGE.
- > DWELLING CIRCA. 2960 SQ FT.
- > FOUNDATIONS IN PLACE APPROVED BY BUILDING CONTROL.
- > DETACHED GARAGE PARTIALLY CONSTRUCTED.
- ➤ 4 BEDROOMS, 3 RECEPTION AREAS, PLUS FANTASTIC SUN TERRACE SEE FLOORPLANS ATTACHED.
- > ELECTRIC ON SITE.
- > CONSENT TO DISCHARGE GRANTED.
- > A FANTASTIC OPPORTUNITY FOR THOSE WISHING TO BUILD THEIR DREAM HOME.
- > SURE TO APPEAL TO THE DISCERNING DEVELOPER / CONTRACTOR.
- ➤ READY-TO-GO!







APPROVAL OF RESERVED MATTERS

Planning (Northern Ireland) Order 1991

Application No:

M/2006/2162/RM

Date of Application:

11th December 2006

Site of Proposed Development:

200m West of 8, Minneveigh Road.

Description of Proposal:

Erection of Dwelling.

Applicant:

Address:

Agent:

Address:

Outline Application Number: M/2003/1281/O;

Drawing Ref: 01, 02, 03, 04

With respect to the above proposal for development, being matters reserved in the outline planning permission specified above, the Department of the Environment, in pursuance of its powers under the above-mentioned Order, and in accordance with your application

HEREBY APPROVES

the said reserved matters subject to compliance with the following conditions which are imposed for the reasons stated:

- As required by Article 35 of the Planning (Northern Ireland) Order 1991 the development to which this approval relates must be begun by whichever is the later of the following dates:-
- i. The expiration of a period of 5 years from the grant of outline planning permission; or
- ii. The expiration of a period of 2 years from the date hereof.

Reason: Time limit.

The vehicular access, including visibility splays and any forward sight line, shall be provided in accordance with the approved plans, prior to the commencement of any works or other development hereby permitted.

Application No. M/2006/2162/RM

DC1001MW

Omagh Planning Office



See also Explanatory Notes attached

INVESTOR IN PEOPLE



Reason: To ensure there is a satisfactory means of access in the interests of road safety and the convenience of road users.

3. The area within the visibility splays and any forward sight line shall be cleared to provide a level surface no higher than 250mm above the level of the adjoining carriageway before the development hereby permitted is occupied and shall be retained and kept clear thereafter.

Reason: To ensure there is a satisfactory means of access in the interest of road safety and the convenience of road users.

Informatives

1. Not withstanding the terms and conditions of the Department of Environment's approval set out above, you are required under Article 71 - 83 inclusive of the Roads (NI) Order 1993 to be in possession of the DRD's consent before any work is commenced which involves making openings to any fence or hedge bounding the site. The consent is available on personal application to the Roads Service Section Engineer whose address is: Main Road Moygashel. A deposit will be required.

It is the responsibility of the developer to ensure that surface water does not flow from the site onto the public road.

The existing roadside drainage is accommodated and no water flows from the public road onto the site.

Surface water from the roof of the development hereby approved does not flow onto the public road, including the footway.

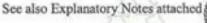
Dated: 4th April 2007

Authorised Officer

Application No. M/2006/2162/RM

DC1001MW

Omagh Planning Office











FRONT ELEVATION



SIDE ELEVATION

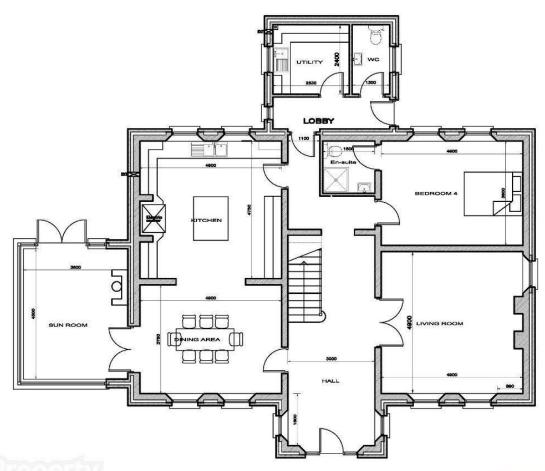








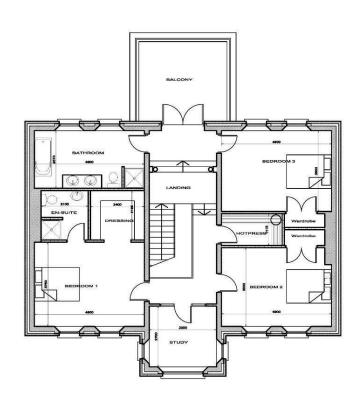




GROUND FLOOR PLAN

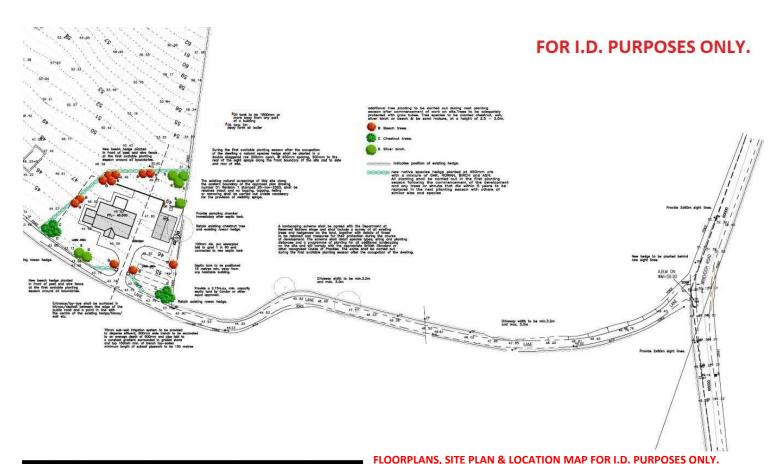
Total floor area 2960 sq ft plus Garage















Want to know what your property is worth?

- > Free no obligation pre sale/ pre let valuation.
- > Market leading sales record.
- > Competitive sales & rental rates.
- > RICS member firm.
- > Professional & efficient service.
- > Over 100 years local combined experience.

SALES / LETTINGS / MANAGEMENT / VALUATIONS / MORTGAGE ADVICE

🙀 RICS 🚎 www.tomhenryandco.com/www.tomhenryrentals.com/028 87726992

N.B.

Tom Henry & Company Limited gives notice to anyone who may read these particulars as follows. These particulars do not constitute any part of an offer or contract. Any intending purchasers or lessees must satisfy themselves by inspection or otherwise to the correctness of each of the statements contained in these particulars. We cannot guarantee the accuracy or description of any dimensions, texts or photos which also may be taken by a wide camera lens or enhanced by photo shop All dimensions are taken to the nearest 5 inches / 0.25 acres. Descriptions of the property are inevitably subjective and the descriptions contained herein are given in good faith as an opinion and not by way of statement of fact. Tom Henry & Co. have not tested any equipment, apparatus, fittings or services and cannot verify that these are in working order and do not offer any guarantees on their condition.

VALUATIONS.

Should you be considering the sale of your own property we would be pleased to arrange through our office a Free Valuation and advice on selling without obligation.

FOR FULL DETAILS & ARRANGEMENTS TO VIEW PLEASE CONTACT THE SOLE AGENT.